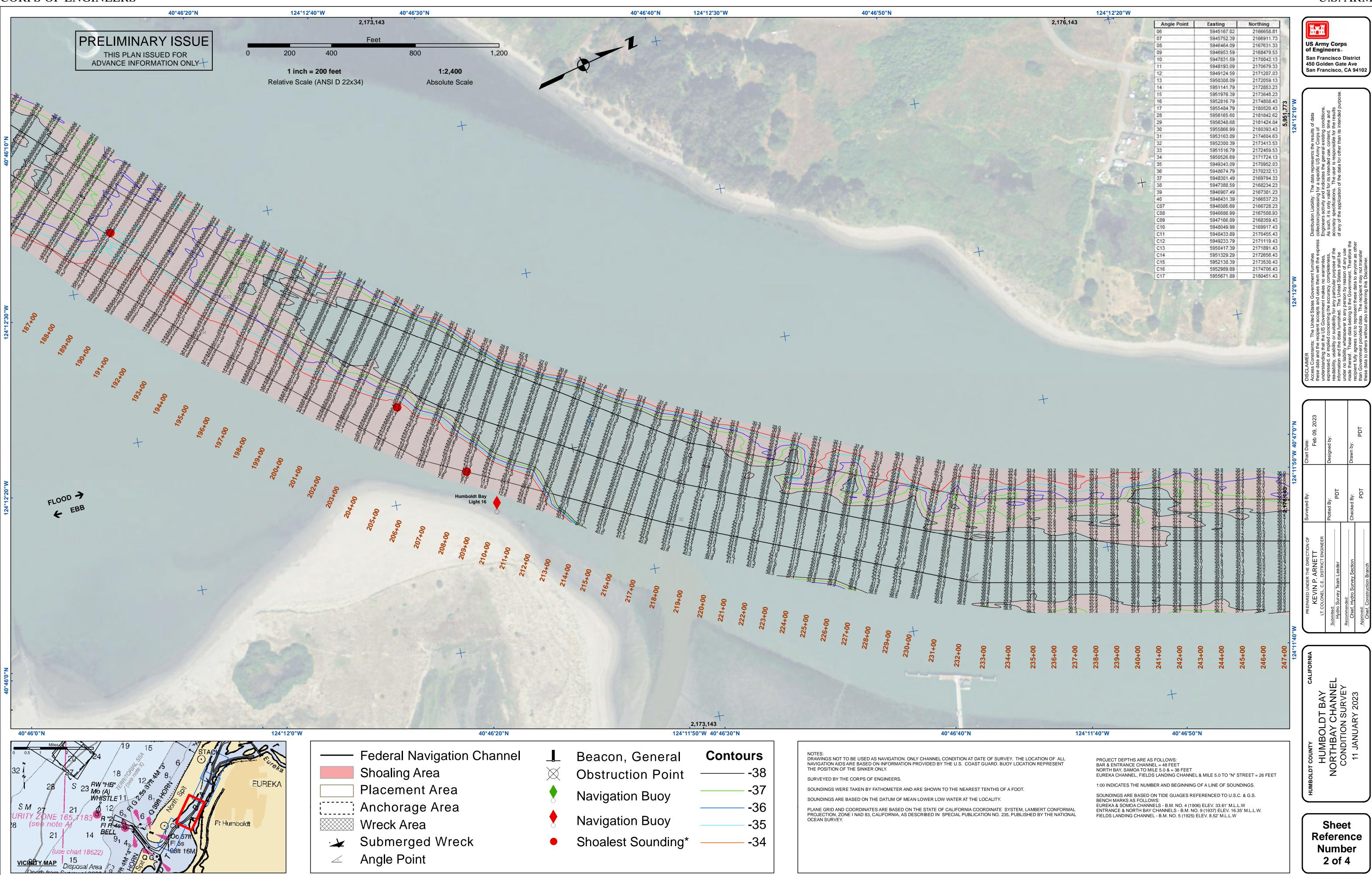


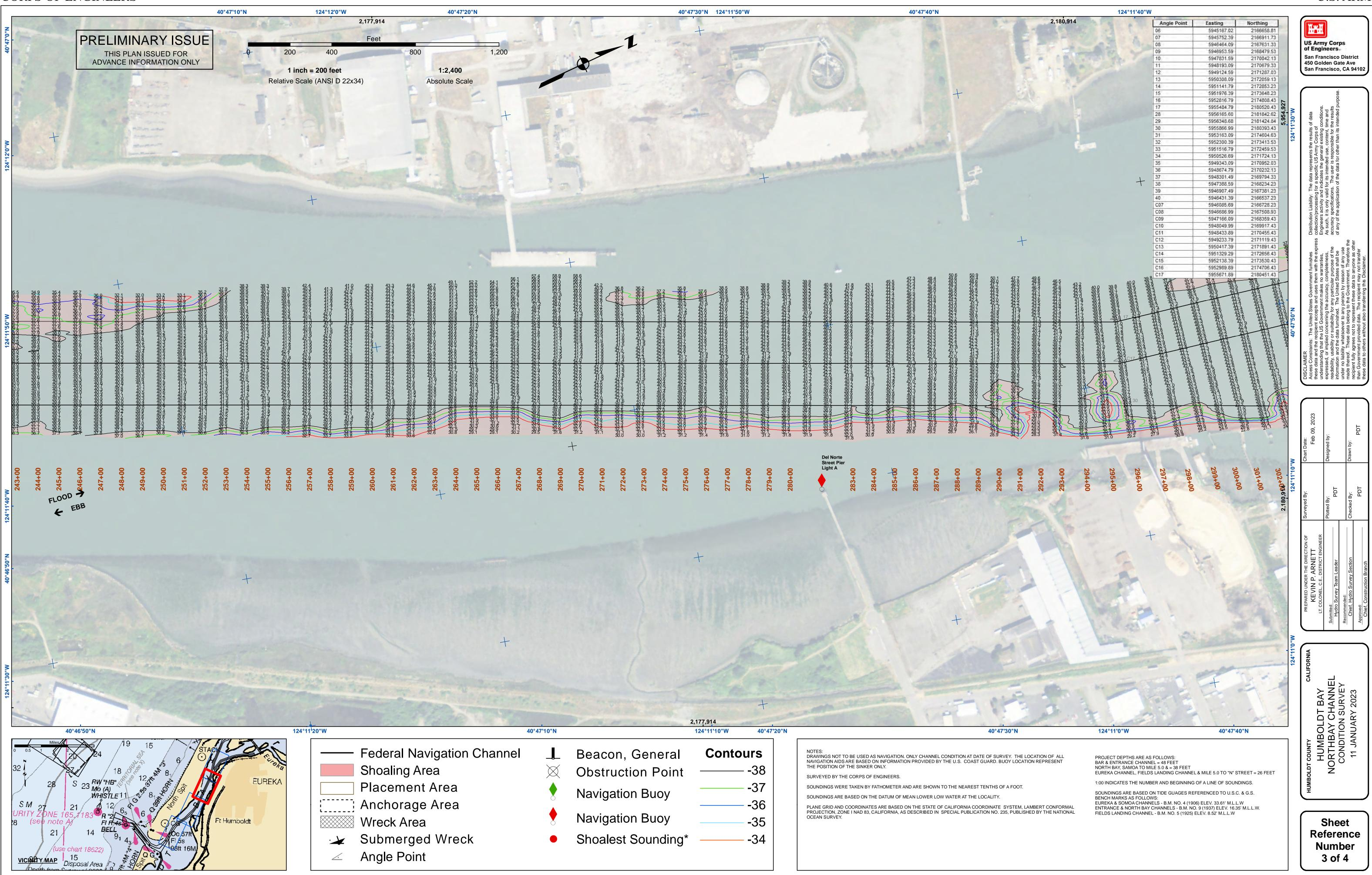
U.S. ARMY



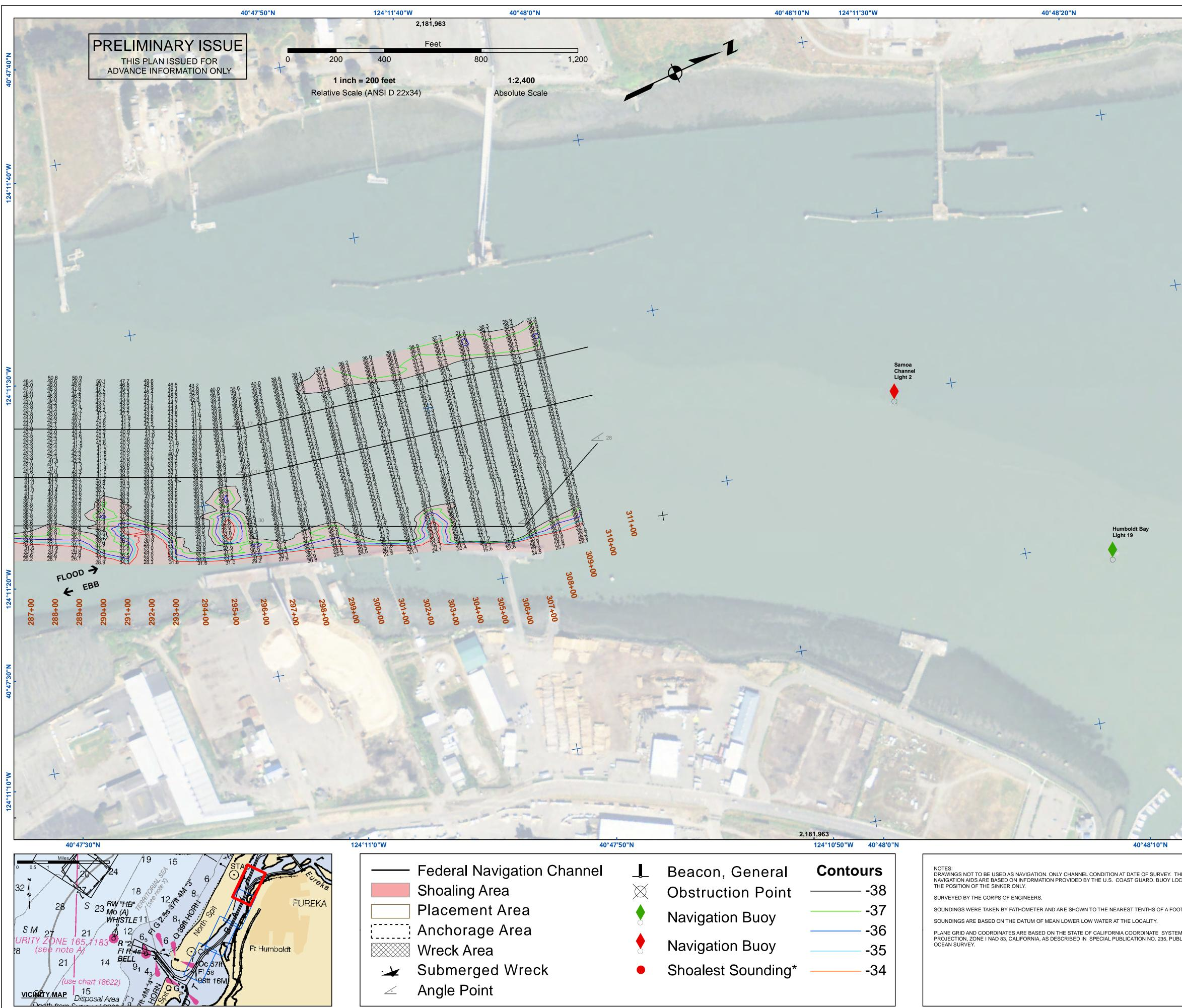


el		Beacon, General	Contours
	\bigotimes	Obstruction Point	
		Navigation Buoy	
		0 ,	
		Navigation Buoy	
	•	Shoalest Sounding*	

U.S. ARMY



U.S. ARMY



nel	Beacon, General Obstruction Point	
	Navigation Buoy	
	Navigation Buoy	

U.S. ARMY

							0.0.7110	. • 1
2,184,963	124°11'20				-	(7
2,104,303		Angle Point 06	Easting 5945167.02	Northing 2166658.81			HWH	
		07	5945752.39	2166911.73			US Army Corps	
		08 09	5946464.09 5946953.59	2167631.33 2168479.53			US Army Corps of Engineers	
		10	5947831.59 5948193.09	2170042.13 2170679.33			San Francisco District 450 Golden Gate Ave	
		12	5949124.59	2171287.03			San Francisco, CA 9410	2)
		13 14	5950308.09 5951141.79	2172059.13 2172853.23				
		15 16	5951976.39	2173648.23			o se	
		17	5952816.79 5955484.79	2174808.43 2180520.43	,551		Distribution Liability: The data represents the results of data collection/processing for a specific US Army Corps of Engineers activity and indicates the general existing conditions. As such, it is only valid for its intended use, content, time and accuracy specifications. The user is responsible for the results of any of the application of the data for other than its intended purpose.	
		28 29	5956165.60 5956348.68	2181842.62 2181424.84	5,956,551		Distribution Liability: The data represents the results of data collection/processing for a specific US Army Corps of Engineers activity and indicates the general existing conditions. As such, it is only valid for its intended use, content, time and accuracy specifications. The user is responsible for the results of any of the application of the data for other than its intended p	
		30	5955866.99	2180393.43	5	1.24 TITU W	Distribution Liability: The data represents the results of data collection/processing for a specific US Army Corps of Engineers activity and indicates the general existing conditio As such, it is only valid for its intended use, content, time and accuracy specifications. The user is responsible for the resu of any of the application of the data for other than its intende	
		31 32	5953163.09 5952300.39	2174604.63 2173413.53	è V C	4	Distribution Liability: The data represents the results collection/processing for a specific US Army Corps of Engineers activity and indicates the general existing cAs such, it is only valid for its intended use, content, t accuracy specifications. The user is responsible for that accuracy specification of the data for other than its i of any of the application of the data for other than its i	
		33	5951516.79	2172459.53		-	tts the krmy (ieral e ise, c spons other	
		34 35	5950526.69 5949343.09	2171724.13 2170952.03			u S⊿ US⊿ e gen ded u is res a for c	
		36	5948674.79	2170232.13			ta rep becific tes th inten user e dat	
	+	37 38	5948301.49 5947388.59	2169794.33 2168234.23			ne dat r a sp for its The th th	
		39 40	5946907.49 5946431.39	2167381.23 2166537.23	C		ty: Th ing fo and i valid trions cations	
		C07	5946085.69	2166728.23			iabilit bcessi only scifica applia	
		C08 C09	5946686.99 5947166.09	2167508.93 2168359.43			tion L an/prc ars ac i, it is y spe if the	
		C10	5948049.99	2169917.43			stribu llectic glinee such curac any o	
		C11 C12	5948433.89 5949233.79	2170455.43 2171119.43			<i>(</i>)	
F		C13	5950417.39	2171891.43			b the se se se other	
		C14 C15	5951329.29 5952138.39	2172658.43 2173530.43			ishes the e nties, ness, ie of t iall be any u erefo e as	ner.
		C16	5952989.89	2174706.43			it furr varrar urpos tes st tes st nt. Th nr. Th not tr	Isciali
		C17	5955671.89	2180451.43			nmen them no w no w Jarpi J Stat rasc rrmer rrmer ta to ta to	เป ยุเ
						\$	DISCLAIMER Access Constraints: The United States Government fumishes these data and the recipient accepts and uses them with the express understanding that the US Government makes no warranties, expressed, or implied concerning the accuracy, completeness, readability, usability or suitability for any particular purpose of the information and the data furnished. The United States shall be under no liability whatsoever to any person by reason of any use made thereof. These data belong to the Government. Therefore the recipient fully agrees not to represent these data to anyone as other than Government provided data. The recipient may not transfer	ring ti
					101 H D D D D D D D D D D D D D D D D D D		ates C s and nent n e acc any p The l The l the (the c	nster
				+	40 V C	4	ed Sta ccepta vernm ing th ty for hed. ong tc ong tc any a. Th	so tra
							 Unité ent ac S Gov S Gov rcerni itabili itabili itabili itabili tabili itabili tabili tabili<td>out al.</td>	out al.
						2	: The recipie the U; d cor or su data 1 data 1 data 2 data 2 data 3 data 3 data 3 data 4 data 3 data 3 data 4 data 3 data 3 data 3 data 3 data 3 data 4 data	s with
					1010	40 ⁻ 48 ⁻ 30 ⁻ N	These of the second sec	others
					ç	4 0	MER onstrading anding d, or n and n and liabili fully a ernm	a to c
							DISCLAIMER Access Const these data an understandinç expressed, or expressed, or readability, us information ar under no liabi made thereof recipient fully than Governm	se dat
							DIS Acc thes exp info und und thar reci	the
L								
Т						1		7
							ņ	
							, 202 T	
							ate: Feb 09, 2023 d by: y: PDT	
							Chart Date: Feb Designed by: Drawn by: F	
							Chart Datt Fq Designed Drawn by:	
						W_00.01.14.1		
					63	7 4 -	By: :: PDT PDT	
					2,184,963	-	ed By: By: PI PI	
					2,1		Surveyed By: Plotted By: PC Checked By: PT	
							<u>й </u> <u></u>	-
	+							
							PREPARED UNDER THE DIRECTION OF KEVIN P. ARNETT I. COLONEL, C.E., DISTRICT ENGINEER ted: dro Survey Team Leader mended: ief, Hydro Survey Section	
							PREPARED UNDER THE DIREC KEVIN P. ARNET LT. COLONEL, C.E., DISTRICT EN mitted: Hydro Survey Team Leader ommended: Chief, Hydro Survey Section	anch
							P. A P. A E., DIS M Le	Chief, Construction Branch
							PREPARED UNDER KEVIN P. LT. COLONEL, C.E., pmitted: Hydro Survey Team commended: Chief, Hydro Survey	ructio
							PREPARED L KEVI LT. COLONEL LT. COLONEL Litted: ydro Survey mmended: hief, Hydro Suved:	Const
							PREPAR KE LT. COLO LT. COLO Submitted: Hydro Sur Recommended Chief, Hyc	hief,
							PRE LT. C Submitted Hydrc Chief,	
								ノ
						2		1
					-	†	AIN	
					MIII OF 10 F0 FC F	4	FOR	
						-	california L	
			+					
							3A) 3A) 3VI 3VI 323	
1321							DT BAY CHANNE V SURVEY RY 2023	
See 1								
	124°10'40"W		40°48'20"N				COUNTY HUMBOLDT BAY RTHBAY CHANNE CONDITION SURVEY 11 JANUARY 2023	
							r county HUMBOI ORTHBAY CONDITIO 11 JANU/	
THE LOCATION OF ALL	PROJECT DEPTHS ARE AS							
OCATION REPRESENT	BAR & ENTRANCE CHANN NORTH BAY, SAMOA TO M	IEL = 48 FEET						
	EUREKA CHANNEL, FIELD	S LANDING CHANNE	L & MILE 5.0 TO "N" ST	REET = 26 FEET			BOLDT COUNTY HUM NORTHI COND 11 JA	
DOT.	1:00 INDICATES THE NUM						HUMB	
	SOUNDINGS ARE BASED BENCH MARKS AS FOLLO	WS:					<u> </u>	J
EM, LAMBERT CONFORMAL IBLISHED BY THE NATIONAL	EUREKA & SOMOA CHANN ENTRANCE & NORTH BAY	CHANNELS - B.M. NO	O. 9 (1937) ELEV. 16.35					
IBLISHED BY THE NATIONAL FIELDS LANDING CHANNEL - B.M. NO. 5 (1925) ELEV. 8.52' M.L.L.W							Sheet	
			Reference					
							Number	
							4 of 4	
					1		4 01 4	1

4 of 4